# Needwood Mansion 18MO397



## Montgomery College Life Long Learning

By Michael Dwyer and Vivian Eicke

April 2009

#### **Early Land History**

Needwood, a large brick edifice of generous proportions, traces its history back to the original

land patent of 1,000 acres entitled Needwood. The Needwood patent was granted to John Cooke, a pioneer of the region, in 1758. A dwelling house and many log houses are listed on the patent and described as "very leekey and indifferent, being very old...." The Needwood patent was sold in parts and resurveyed. In 1832, William Robertson purchased 759 acres of the land from William Wooton. The Robertson had settled in the area in the 1700's at Milton Farm which later became associated with Muncaster Mill. William Robertson married Harriet Cooke, a grand-daughter of John Cooke, who later inherited 850 acres considered the "middle portion" in the stretch of Cooke's land that ran from Rock Creek to Crabb's Branch. William Robertson's land holdings, through his wife's purchases, grew in size. He established himself as a prosperous farmer in the Rock Creek community.



Harriet Cooke Robertson

#### <u>Sunnyside</u>

In 1842, he deeded to his son, William George Robertson, that parcel of 759 acres which he had purchased in 1832 together with the buildings and improvements located on the property and "and also the following Negroes, namely, Margery, Levi, Sally, Solomon, Ephraim, and Bill...." During this time, farm became known as Sunnyside. Robertson acquired one of the first insurance policies sold by the Mutual Insurance Company for his new property as a "one and a half story, log dwelling, weatherboarded and plastered throughout and well finished—one chimney—ashes kept in an iron vessel under cover." There is also a description of a detached log kitchen, a log meat house, and other buildings. Some of these buildings were possibly constructed on the property before Robertson ownership. As the 1758 patent enumerates, there is a recorded of log structures throughout the Rock Creek region in the early days of settlement.

#### **Prosperity**

In 1857, William George applied for a new policy to include his recent construction (1856): "a new two story brick dwelling with and adjoining former wooden building-5 rooms and passages—2 chimneys—built and finished in a substantial manner". William George Robertson, in building his new brick dwelling was giving evidence that he had become a wealthy planter who owned a large and busy plantation that employed the use of slave labor. By this time William George owned 13 slaves. The new dwelling was constructed in the style of the late Federal period and incor-



Needwood Mansion ca. 1933

porated Greek Revival details. The design was reminiscent of the fashionable townhouses of merchants in Georgetown—not a farmhouse built in the country by a farmer.

#### **Misfortune**

At the outbreak of the Civil War, tragedy struck the Robertson family when William George Robertson and his horse were struck and killed by a bolt of lightening outside of the entrance gate to his new house on June 26, 1861. He left his wife, Mary Victorine Key Scott Robertson, a widow with nine living children and another on the way. His mother Harriet Cooke Robertson, a widow herself by this time, took on the task of helping Mary Victorine raise her children.



Mary Victorine Robertson (seated second from left) with nine of her ten surviving children. She was the mother of thirteen children, but three died as infants. Photo ca. 1880.

#### Civil War Association

The oldest son, William George Robertson, Jr., enlisted as member of Mosby's Rangers of the Confederate Army in March 1864. Because of the Robertson's southern leanings, Sunnyside was suspect and under scrutiny during the war as a haven for Confederates. At one point, the Mary Vic-



Captain Walter Bowie

torine was reportedly saved from being arrested by appearing on the porch with a baby in her arms. The Battle of Rickett's Run (a fight between Quakers from Sandy Spring, Confederate Capt. Walter Bowie and eleven of his men) occurred in close proximity on October 7, 1864. A letter written by a principle character in the battle mentions the "the Rebs took the road by Emery Church (now Emory Lane) through Wm. Geo. Robinson's (Robertson's) and out to Rickett's Creek." The Robertson were reported to have stored their grain inside the house as well as stabling horses indoors when there was a threat of confiscation. After the war, William George, Jr., attended a reunion and offered a A Tribute to Mosby's Raid at Berryville, Virginia, in which he refers to

himself as a veteran of Mosby's command. William George, Jr. was paroled from Mosby's band at Winchester, Virginia in April 1865.

#### **Post-Civil War Era**

Mary Victorine and her children moved from Sunnyside to Baltimore after the death of Harriet Cooke Robertson in the 1870's. Mary Victorine was originally from Baltimore. She was the daughter of prominent Baltimore lawyer, John Scott, and a relative of the Key (Francis Scott Key) and the Fitzgerald families. Between the time she moved out until the purchase of the property by George Washington Columbus Beall in 1881, the property was rented out.

George Washington Columbus Beall was a member of the Beall (pronounced Bell) family that had been established in Montgomery County since the eighteenth century. Oral history claims that G.W.C. Beall, who was against slavery, burned down the slave quarters upon arrival at Sunnyside. Beall and his wife Mary Anne Palmer of Woodlawn, experienced prosperity at Sunnyside and contributed to the social prosperity and economical growth of the community. *The Sentinel* newspaper mentions in 1904 that "the leap year dance at Mr. Columbus Beall's home, Sunnyside, near Derwood, this county, was a great success." Edward Palmer Beall and Frank Beall bought out the other heirs when their father died. In 1925, they converted Sunnyside from general farming to dairying. Since the railroad ran less than a mile away in Derwood, the milk could be conveniently shipped to the cities making dairying a successful venture. The Bealls sold the the farm after almost seventy years of ownership to the Stickles in 1948.



Edward Palmer Beall standing on the front porch of Needwood Mansion, 1905. Notice the original 1 1/2 story log section in the background.

#### **Modern Times**

Mr. Wilmer Stickles became the president of the Montgomery County Farm Bureau and was representative of the post-World War 2 era of gentlemen farmers. After Mrs. Ruth Stickles researched the history of the estate and discovered the original Needwood patent, the name of the farm was changed from Sunnyside back to Needwood. The house and farm were sold to the Eckles family who in turned sold it to the Maryland-National Capital Park and Planning Commission in 1962.



Needwood Mansion and barns, ca 1947, before renovations and addition of brick wing.




Robin Stickles stands in the doorway of Needwood Mansion in 1948. The front porch and door have been removed during the renovations of 1947-48.

Both the Stickles and the Eckles continued the dairy business begun by the Bealls although they greatly improved and modernized the facilities to meet health regulations.

#### **Needwood Today**

When Needwood was acquired by the Maryland-National Capital Park and Planning Commission, developments of the land included the construction of a golf course and the damming of Rock Creek to create Lake Needwood. Due to periods of rental and the ravages of time, the house has undergone a continuing process of restoration under M-NCPPC ownership. Today Needwood is utilized to house the offices of the Parks Department and is a successful example of adaptive re-use in preservation.

Tornado damage to Needwood Mansion 1968. Trees blown over during the tornado punched a large hole in the roof and knocked down chimneys.



### **1848 Insurance Policy for Needwood**

Eight !	
370	pplication of W. George Robertson
343	montgowery
- 16	MUTUAL FIRE INSURANCE COMPANY for the sum of \$2540 to wit: On
ille	Amount insured. Rate Per Ct. Rate Pro Ct. Rate Of Present State Of Present
Ox.	Ducelling House 12 to 1 2 2 2 2 2 2 2 2 2 2 2 2 2 2 2 2 2 2
1/4	Household Furnitaire therein Qingle All St.
	Secured; and if pipes pass into five on upper story, it shall be with an elbow, and flue shall be built with brick, haid flat. No pipe shall pass through side will or roof.
(3)	Amount of Premium Note, \$127
\ \frac{1}{2}	Street Horse (\$60) . 180 5 3 100 1 Per cent. paid, \$ 432
>	Mill osened by him -
gent	Seventy House \$8000 5 4 \$120 Policy and Survey, 3
	\$2540 V27
	Title in Fee, uninscendent, beeche à la coppliant,
	of 12 Stone, a no Quelling, weather lowered of Cafens there thet, trele
- 23	that the 38 in 16 met in nour contry on Come floor & 3 changes
A.	in Will ienser Cover _
3	Log Meat House about 35 feet from Kilchen, 18 feet squaw-
2	many were and one work who south sede of Omllang-
	tongart. N. 10.
	Frame Stattes, a bout odly 30 feet.
NG O	Levenly House Log, 24 by 16 feet, distant from Quelling about 27497 -
st 01	
lice	Com crit, Carriago Mayon Houses 30 by 38 feet of frames -
Of A	A two stery Barn 42 by to feet inclusing overet 3 sides
pplid	All the a love Building on inger a upair, twostof them
2	need_
	Montge Robertson applicant

#### **Transcription of 1848 Insurance Policy**

Application of William George Robertson of Sunny Side in the County of Montgomery for Insurance against FIRE, by the MUTUAL FIRE INSURANCE COMPANY of Montgomery County for the sum \$2,540 to wit: On

	Amount Insured	Rate Per C.T.	Amount of Premium Note		Estimated Cash value of property exclusive of Land	No ashes shall be kept in wooden vessels in or about the building insured. All fire or chimney boards shall be lined at the bottom with tin or other metal. If a stove be used, pipes passing through floor or partition, shall be secured with an earthen collar or metallic cylinder, or otherwise sufficiently secured; and if pipes pass into flue on upper story, it shall be with an elbow, and flue shall be built with brick, laid flat. No pipe shall pass through side wall or roof.
	Dollars		Dollars	Cts		Amount of Premium Note, \$127
Dwelling House & Kitchen	\$750	5	37	50	\$1,000	Per cent. Paid \$4.32
Household Furniture therein						Int. to Jan Stamp
						Policy and Survey 3.10
Barn and Shed	\$900	5	45		\$1,200	Canceled August 19 1881 Burnt
Goods and Hay in buildings herein described						
Stable	\$300	5	15		\$450	
Horses and Cattle in said building						
Tobacco House	\$150	5	7	50	\$200	
Wagon and harness in said building						
Meat House (\$60)	\$60	5	3		\$100	
Stone owned by him						
Mill owned by him						
Corn, Carriage & Wagon House	\$300	5	15		\$450	
Servants House	\$80	5	4		\$120	
	\$2,540		127			

Edw. Stabler, Agent

Rockville, Post Office of Applicant

Title in fee, unincumberd, occupied by applicant

A 1 1/2 story Log Dwelling, weatherboarded & plastered throughout & well finished 38 by 16 feet—Two rooms & entry on lower floor—3 chambers & passage on 2nd floor—1 chimney—3 fireplaces—ashes kept in an iron vessel under cover—

Log Kitchen 15 feet square 1 story, detached about 10 fee from House

Log Meat House about 35 feet from Kitchen, 18 feet square—nearly due East—Porch 10 by 38 feet on south side of Dwelling

Tobacco House & Shed 25 feet square & distant from Dwelling about 10 about 100 yards NW—

Frame Stable about 50 by 30 feet

Servants House Log, 24 by 16, distant from Dwelling about 27 yd—nearly east

Corn crib, carriage & wagon House 30 by 38 feet of frame—

A two story Barn 42 by 60 feet, including [?????] - 3 sides of Lower Story of stone 9 feet high—16 feet [?????] roof

All the above Buildings are in good repair, & most of them new

[signed] WmGeo Robertson applicant

#### 1857 Increase of Insurance for Needwood

M I	No. 75, Application of William George Robertson (mounte)
6	Farmer of
13	for Insurance against FIRE, by the MUTUAL FIRE INSURANCE COMPANY OF MONTGOMERY COUNTY, for the sum of \$ 2500 to wit: On
C. Chiller	Amount factorial Bate per cent.  Dallars.  Dallars.  Disconting House   Brill 2500 5 125 3500  Honorhald Furniture Barr and Need
	Lu Cetter of Wy Receiver word Int. (1 Mos Days.)  Lu Cetter of Wy Receiver word Int. (1 Mos Days.)  Cle Leux of project to wife Holiel Me Do Jan., 1858 \$ 5.13  Policy, Survey, and State tax, 1.25  Stamp on Note 06
	2500 125 3500
north in	Title as in former application -  Jitle as in former application -  June The Story Brite dwelling, covered with state tadjoining former Worden brilding, 32441 feet fine rooms thropular - a ges - 2 chimneys - b fire places - 2 perches 10 x 32 + 9 x 12 pet - bull their in a substance at manner -
	Mucho Robertion applicant
County P.	
ost Office of .	The undersigned have seen the dwelling above desinted and do not think the Cash value affined to the same is to high to the best our knowledge thelig-
Applicant.	Edwin M. Muneastin & Thos Hunter
	vies Dunce

#### **Transcription of Policy Increase 1857**

No. 75 Application of William George Robertson (increase)

Farmer of

In the county of Montgy for insurance against FIRE, by the MUTUAL FIRE INSURANCE COM-PANY OF MONTGOMERY COUNTY, for the sum of \$2,500 to wit: On

TAILT OF MONTOOMERT COC	,,,,,		a σ. φ=,σ	,,,,		<b>5.</b> 11
	Amount Insured	Rate Per C.T.	Amount of Premium Note		Estimated Cash value of property exclusive of Land	No ashes shall be kept in wooden vessels in or about the building insured. All fire or chimney boards shall be lined at the bottom with tin or other metal. If a stove be used, pipes passing through floor or partition, shall be secured with an earthen collar or metallic cylinder, or otherwise sufficiently secured; and if pipes pass into flue on upper story, it shall be with an elbow, and flue shall be built with brick, laid flat. No pipe shall pass through side wall or roof.
	Dollars		Dollars	Cts		Amount of Premium Note, \$125
Dwelling House & Kitchen	\$2,500	5	37	50	\$3,500	Int. 9 ,Mos—Days
Household Furniture therein						1st Jan., 1858 5.63
						Policy and Survey and St. Tx.
						\$1.25
Barn and Shed						Stamp on note
Hay, Grain, &c, in Barn						Postage 06
						\$6.94
	\$2,500		125		\$3,500	

See letter of W.G. Robertson about distribution of property to wife and children July 11, 1879 RRG

Ashes shall not be kept nearer than 25 yards to the Insured buildings, unless in brick or stone ash houses.

Title as in former application—

A new Two Story Brick dwelling, covered with slate & adjoining former Wooden building, 32 x 41 feet—five rooms & two passages—2 chimneys—6 fireplaces—2 porches—10 x 32 & 9 x 12 feet—built and finished in a substantial manner

[signed] WmGeo Robertson applicant

The undersigned has seen the dwelling above described and do not think the Cash Value affixed to the same is too high to the best of our knowledge and belief.

[signed] Edwin M. Muncaster

[signed] Thos. Hunter

#### Robertson Family Burial Plot St. Mary's Catholic Church, Rockville, MD

This is t h e



Robertson family plot in St. Mary's Catholic Church churchyard at the corner of Veirs Mill Rd and Rt. 355. Most of the Robertsons who lived at Needwood are buried here.



This is the grave of three of the Robertson children who died in infancy. They are Henry Sothoron Key born in 1854, Maria born in 1855, and Francis Xavier no birth date register. It is not known at the present time just when these children died.



Page 11

#### **Robertson Family Church Records**

#### St. Mary's Catholic Church, Rockville. MD

SURNAME: ROBERTSON DATE: 30 November 2007

<u>TASK:</u> Provide information on the William George Robertson family who use to reside at Needwood Mansion, Rockville, MD. Provide information on baptisms, first communion, confirmation, marriage and burial records on the following individuals:

William George Robertson, Sr. (1819 – 1861)

Mary Victorine Robertson (Mrs. William George Robertson, Sr.) (1822 – 1901)

William George Robertson, Jr. (1844 – 1924)

John S. Robertson (1845 – 1909)

Eliza K. Robertson (1845 – 1911)

Samuel S. Robertson (1848 – 1902)

Maurice Robertson (1849 - ????)

Nathan C. Robertson (1852 - 1902)

**Edmond K. Robertson (1853 – 1907)** 

Harriet Robertson, Jr. (1854 - ????)

Henry Sothoron Key Robertson (1854 - ????)

**Maria Robertson (1855 - ????)** 

Mary Victorine Key A. Robertson (1858 – 1895)

Thomas P. Robertson (1862 - ????)

Francis Xavier Robertson (???? - ????)

**William Robertson (1795 – 1852)** 

Harriet Cooke Robertson (1795 – 1877)

SOURCES RESEARCHED: St. Mary's Roman Catholic Church, Rockville MD

**RESULTS:** All Robertson entries were transcribed, even if not included on list above. The condition of the record books does not allow for photocopies.

- Combined Register: Baptism September 9, 1813 to July 31, 1842

Marriage January 11, 1814 to January 21, 1836

No Robertsons listed

- Combined Register: Baptism August 30, 1835-December 30, 1869

First Communion December 7, 1862 – June 13, 1865

Confirmation September 20, 1855 – April 12, 1869

Marriage September 29, 1835 – August 17, 1865

Burials: "Wm. S. Robertson buried at Rockville June 28, 1861 age \_\_\_\_", s/ M. Dougherty

Marriage: pg. 314: 1842 "William G. Robertson, Mary V. K. Scott married in the city of Baltimore, Feb 1st 1842".

#### Baptisms:

- Pg. 30: Robertson, Wm. G, born 15<sup>th</sup> Feb, Bapt. 23 April 1844, Robt. M. (?). Scott and Eliza O(?), sponsors. Wm. G. and M. V. Robinson parents. s/ M. P. Gallegher
- Pg. 34: Robertson, John V.; Eliza K., born twins, 1<sup>st</sup> of Dec. 1845; bapt. 16 of Aug 1846. The First baptism in Ft. Rose. Mrs. E. Maker and Mich. P. Galligher, sponsors, Wm. G. and Victorine V. Robinson parents
- Pg. 57: Robertson, Nathan C.; March 17, 1853, bapt. (sine ceremoniis), Nathan Cook, son of William Geo. and Victorine Robinson, born Dec. 23, 1852. s/ F. E. Boyle

Note: all three preceding entries listed child as Robertson, parents as Robinson

Pg. 72: Robertson, H. M. (near Rockville), April 6, 1854 bapt. Harriet Mary, born March 17/54 of William G. Robertson and Mary Victorine Scott. Sponsor Mrs. C. Fitzgerald. s/ M. Dougherty

Roberson, H. S. (idem.) April 6, 1854 bapt. Henry Sotheron born March 17/54 of William G. Robertson and Mary Victorine Scott, his wife. Sponson (Mr.? Wm?) Richardson.

s/ F. M. Dougherty

Pg. 97: Robertson, M., near Rockville, Nov. 14 1855 baptized Maria born Sept. 12/55 of Wm.

G. Robertson and Victorine Scott his wife. Sponsor Fanny Noland. s/ J. W. Dougherty

found on that page or adjacent pages. Page 124 would be March 1858.

Pg. 132: Robertson, M.V: Sept. 17 / 58 baptized Mary victorine, born July 31/58 of Wm. G. Robertson and Victorine Scott, his wife. Sponsor (?) Martha Hunter

Pg. 191: Robertson, T. P.: May 9, 1862 baptized Thomas Parkin born March 24/62 of Wm. G.

Robertson and Victorine Scott, his wife. Sponsor Miss Boodley s/ J. W. Dougherty

#### **Notation April 2009:**

William Robertson (1795 to 1852) and Harriett Cooke Robertson (1795 to 1877) are buried at Cooke's Range (aka the Pope Farm, owned my M-NCPPC).





These are the headstones for William and Harriett Robertson in the family cemetery located on Cooke's Range (aka the Pope Farm).

# Obituaries for William George Robertson, Sr. and Mary Victorine Key Scott Robertson

Obit Wm. Geo. Robertson from Mont. Co. Sentinel 20 Sep 1861

Death

Obituary

A close personal intimacy- a warm and constant friendship, existing during a period of thirty years- from school-boy days up to mature years- has, by a mysterious dispensation of Divine Providence been suddenly terminated in the death of the late William George Rogertson.

Our friendship knew no chill or fluctuation; and, now, as I contemplate his whole life from an inner and elevated stand-point, it may be recorded, in all truth, that I never knew him to do or say any thing but what was pure, kind and gentlemanly. His nature combined the tenderness and modesty of woman- blended with the sterner attributes of manhood; and his character of conservator, councilor in many vexed questions is now lovingly embalmed in my memory.

He inherited a fair name, with broad patrimonial acres; how he occupied, and what kind of a stewart he proved in the scriptural sense, "he being dead, yet they speak." He was a son, husband, father, master, neighbor and citizen. His walk and daily conversation was the record, without warning and time for correction, on which he was summoned before that august tribunal. We who knew his heart and life, while our hearts are sorely grieved, submit, without murmur, to that wisdom which cometh from above.

In all my experience and observation over no small area of country and men- I write with the full knowledge of all the words import- I never knew a better or purer man. His children, and the youth of his neighborhood, know how he followed the path of duty- a precious legacy, above and beyond all earthly price- which, if they will but observe, they will find it is the way in which honor lies. P.

Washington, D.C., Sept. 11, 1861 Scott-Key family history

**Obit Mary Victorine Key Scott Robertson** 

Departed this life at 4:21[?] [Mrs. M.V.K.R.] on Jan. 1<sup>st</sup> in the 79<sup>th</sup> year of her age.[relic of W.G. R. of Mont. Co.]

This venerable lady was the [and] granddaughter of the late judge John Scott of Baltimore and daughter of John Scott who many years since was at the head of his profession in this city; being an older brother of the late judge T. Parkin Scott, from whom the latter obtained a good share of his legal education.

On the maternal side she was the granddaughter of Hon. Philip Key of Hamburg, St. Mary's Co. who served in the Continental Congress [sic] that met in Philadelphia 1791-1793.

Her bright intellect gave in her conversation a sparkle and richness that charmed her friends; her [?] charity made her dear to the poor and in the family circle at home she well merited the devoted love of her husband and children.

She is survived by seven sons and two daughters her remains were interred at St. Mary's cemetery on Friday.

#### Military Record for William G. Robertson, Jr.

#### **United States Archives & Records**

#### **Admininstration**

Veteran's Identification Service Description - Service Description - General Army

Veteran's First Name: Rank: Arm in Which he Served:

William Enlisted Cavalry

**Veteran's Middle Name:** Kind of Service: Company:

George Volunteer D

Veteran's Last Name: Beginning year of Service: Regiment: Robertson 1864 43rd Virginia

Year of Birth: Ending year of Service:

1844 1865

Year of Death: War in Which he Served: 1924 Confederate, Civil War

(1861-1865)

**State From Which he** 

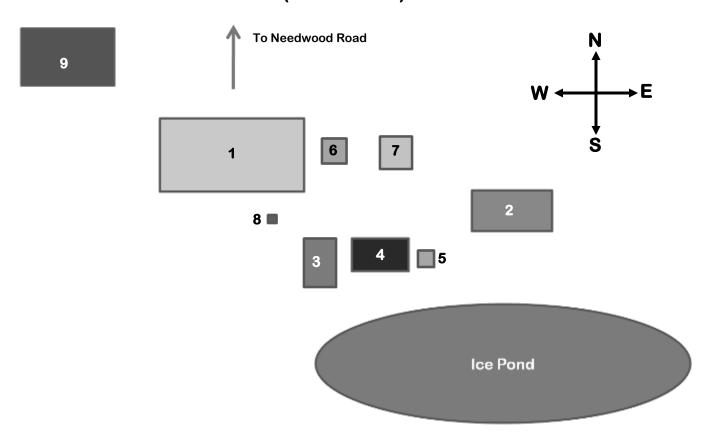
Served:

#### 1860 U.S. Census

OS	22	ice Nocka	elle	-	ts in /th District in the County of Montgomery State day of Septe. 1860. Would have for Marsha										4
Second in	Pariles runbes is the order	The name of every person w place of abode on the first de 1860, was in this family.	these usual sy of June,			Wales Sandara Sandara	Profession, Occupation, or Trade e each person, male and female, ore		ESTATE OWNED.	Place of Birth,	this Ge	Box	1	Whether deaf an	
1	8	VI. 174 . 11 1 2	177	\$	3	O. See	15 years of age.	Real Estate	Value of Personal Estate.	Naming the State, Territory, or Country.	Married wi	andel School	A CREAT PART &	dumb, blind, inmos blicule, pasper, o convict.	:
23	689	0	7:	4	5	6	7	8	9	10	_		13	14	-
	×	Cephus M	Mell	39	M	000	Physician	Kinin	14.500	· oled	-	-	7	7	-
		Cligabeth	1	25	1		/	Section 1			-	255	200	21	
17		of phus		9	14					Mork	-	-	3		. 3
-	-	faunetta /ak	Lusan	26	2		E TO THE STATE OF			and	10	1	3	9.0	3
79	1.41	Jahn Sew	ull.	15	14	13	/			Michigan	1	4	9		4
×_	2	Janes St. Cola	will	42	14		Parner	NI-		ella	1	1 8	111	1	5
_		Mary	1	41	1	-	Lumer	150	2,300	- 4	33	15	0	1	
	-	Elizabeth	9	10	1				- 2	N . N	9	10	1	V x x	7
		Ara	1	15	1				- 10	600 1	3.	2	11/2		8
	25.	Larah	1		M			-	- 9	In a low	in	18	101	1	9
		Mary	4	13	1,				4	8	1	1			10
	1	Samuel	4	11	1	-			1 13	The same of the	0	1	3		
		Aun	4	1	N.	-	11111	100000	NE 18	Det Fred 12			-		19
-	4		4	1	1	_			A 15 ES	and it are		-	3	11	13
		Richard	-	4	14				B. m	"		1	100	1	-
-	-	Jahr	4 4	2	14		diller of	Ditt.		10 10	7.	-	-	g.	14
16	691	Machanich	"	211	4		Harner		1.600	Latin Barb	-	7	00	4 1	15
-	1	Janue They	10	115	di.	150	A LINE	2000		"	-	9	0		16
_		Ellen 1	1	30	X				1.300	4	20	20	4	1 3	17
		ALCO.		11	10			-	-	4	3	-	3.		18
	_	Roberta		1	1		100		- 1	1,	2	= '	3	4	19
	492	George De	0.1.	10	14		Ph.	200		Carried Con	(	5	2	130	90
17-	693	William Robe	at !	1	-	-	Manner		200	Die.	3		3	1 3 1	91
			uson	40	n	-		Brown	17000	1111					99
		Mary.	"	37	1	-			1	W. Tell		-	1	-	93
		Milliam	,	16	he.				50 3		- 2	-	-		
	-	Jahn	4	14	nu		The State of the S	15.74	100	"	23	7	200	200	24
-	-	Eliza	4	14	K		All solvens		-	,	7.3	1	230	, A.	95
-	_	Launel	-	12	he		A Year	100		1	-	1	165		96
-	-	Morris	-	11	80)		The state of the s	7 4	-	*	30	1	20		27
		Edmund		9	in		1	220	. 10	',	20	1	15		28
		hathan		/	hi			. 655	A.		N	1	32	3.5	29
		Harriet	,	2	0	-	71/2/1/2	21111		,	20	,	W	1.00	30
		Mary	-	1	1				-	N	10	,		1 25 25 1	31
		Harrich	1	1.1	8	-			V. Y	No.	· P	1	20	3 - 12	39
		11 11 10	-	64	1	-	1, 11	1000						1 3 3 5 7	33
1		P. K. Ogi		46	m	-	School Jeacher	2	4	hal			-		34
23	694	speodore jas	abs	28 3	lee.		Manager	W. C.		Deland	1	-	-	3	
-	K'	Jahre Dea	uch	2	Pre.		Harried	2,500	2. 600	111	+	+	-		3.5
-		llang.	"	62	X	1	10111		21100	1 1 1	-	-	-		36
100		Margant		30	X		The same of the sa	1800	100	1	23		1		37
		Concelies		29	-		Marmhand		72	100		1	N	1.1.1	38
-		Richard		1	n	-			17		1	11	0		39
		0.7	colored ma		_	27	ga born, No. blind,	-	100	2.0		1	1	20 18 27	40

The 1860 census lists William G. Robertson as a farmer with real estate worth \$32,000 and personal estate worth \$17,000. He has also employed Mr. P.K. Oates from Ireland as a school teacher for his children, and Theodore Jacobs as manager. Robertson's mother Harriet is also listed as living with him.  $_{\rm Page\ 17}$ 

# Layout of Needwood Property, 1848 (Not to Scale)



1 = Main Dwelling: A 1 1/2 story log dwelling, 38 ft. x 16 ft.

2 = Log Servants House: 24 ft. x 16 ft., 27 yds nearly east of main dwelling

3 = Ice House & Slave Quarters: Ice storage with slave quarters above.

4 = Unknown Log Structure

5 = Privy

6 = Log Kitchen: 15 ft. square, 1 story, detached about 10 ft. main dwelling.

7 = Log Meat House: 18 ft. square, nearly due east.

8 = Well

9 = Tobacco House & Shed: 25 ft. square, 100 yds northwest of main dwelling.

Using the 1848 insurance policy, we were able to do a site map of the property as it would have looked in 1848. There were other buildings mentioned, but their locations in relation to the main dwelling were not mentioned, and these were not included in the map.

#### **Other Photos Taken of the Needwood Property**

The following photos were taken of the Needwood Mansion and various areas on the property. All these photos were taken prior to the acquisition of the property by the Maryland-National Capital Park and Planning Commission in 1962.



Needwood Mansion sits at the top of the hill just left of center. The unknown individual is walking across a field that is now covered by Lake Needwood. The view of the mansion from this area is also now obscured by trees.




These photos give different views of the mansion front before renovations.





This photo is looking east. The area in the small valley would be covered by Lake Needwood once Rock Creek was dammed.



This cabin was located in the woods near Needwood. It is unknown just where it was located.

#### Notes

· · · · · · · · · · · · · · · · · · ·

